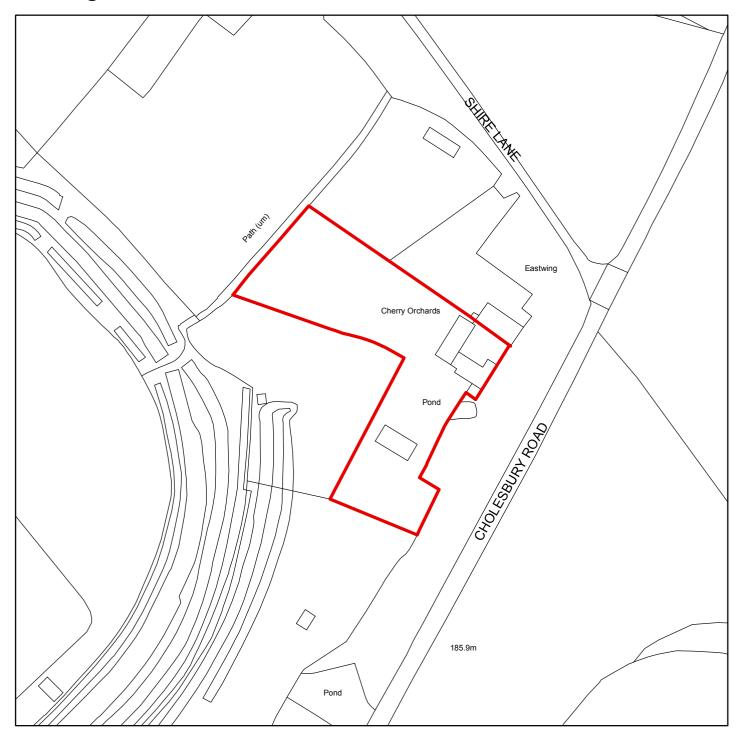
PL/19/0592/FA



Cherry Orchards, Cholesbury Road, Cholesbury Buckinghamshire HP23 6ND



Scale: 1:1,250

This map is reproduced from the Ordnance Survey map with the permission of the Controller of Her Majesty's Stationery Officer $\ \ \ \ \ \$

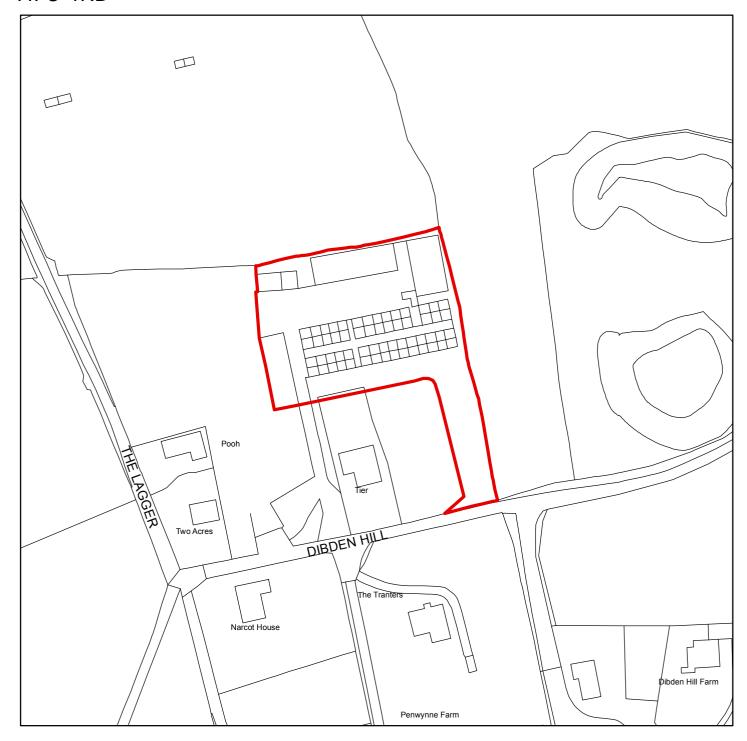
Crown Copyright.

Organisation	Chiltern District Council
Department	Planning & Environment
Comments	
Date	
SLA Number	100033578.2016

PL/19/1724/FA



Tier Cottage, Dibden Hill, Chalfont St Giles, Buckinghamshire HP8 4RD



Scale: 1:1,250

This map is reproduced from the Ordnance Survey map with the permission of the Controller of Her Majesty's Stationery Officer $\ \ \ \ \ \$

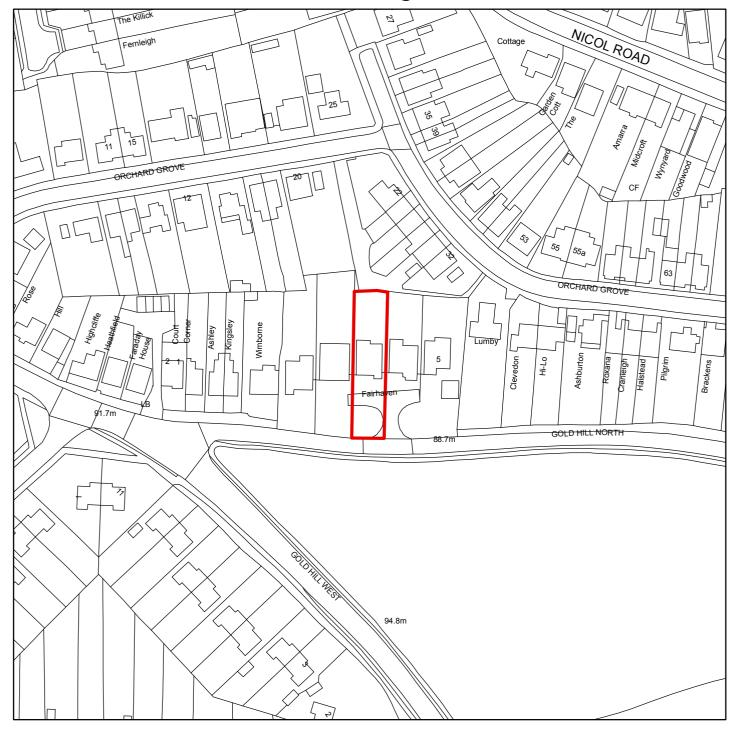
Crown Copyright.

Organisation	Chiltern District Council
Department	Planning & Environment
Comments	
Date	
SLA Number	100033578.2016

PL/19/2029/TP



3 Fairhaven, Chalfont St Peter, Buckinghamshire SL9 9JE



Scale: 1:1,250

This map is reproduced from the Ordnance Survey map with the permission of the Controller of Her Majesty's Stationery Officer $\ \ \ \ \ \$

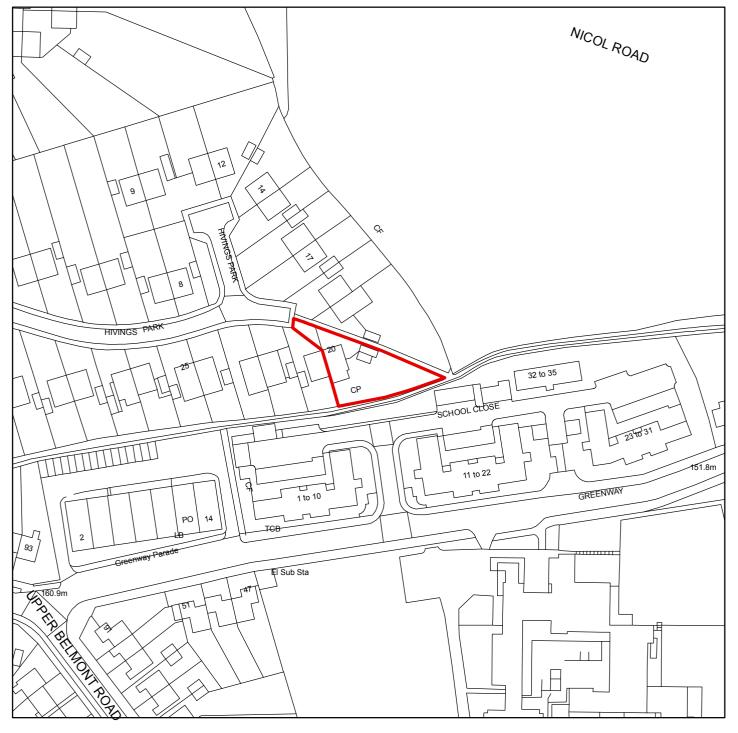
Crown Copyright.

Organisation	Chiltern District Council
Department	Planning & Environment
Comments	
Date	
SLA Number	100033578.2016

PL/19/2428/FA



20 Hivings Park, Chesham, Buckinghamshire HP5 2LF



Scale: 1:1,250

This map is reproduced from the Ordnance Survey map with the permission of the Controller of Her Majesty's Stationery Officer $\ \ \ \ \ \$

Crown Copyright.

Organisation	Chiltern District Council
Department	Planning & Environment
Comments	
Date	
SLA Number	100033578.2016